COMMUNITY FEEDBACK



The Tama Steering Committee has asked to prioritize safer connections for both bikers and pedestrians crossing US Highway 63.



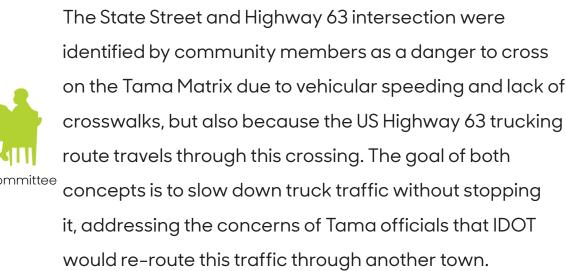
Mobility challenged individuals said that the lack of complete sidewalks along Church, Ann and State Street Mobility Challenged make it difficult to safely navigate this intersection.



Tama parents mentioned that a sidewalk along State Street would make it easier for children to safely reach the Tama Toledo Family Aquatic Center.

COMMUNITY ENGAGEMENT RESPONSE

"Heavy Traffic"



"Better Pedestrian Connections"



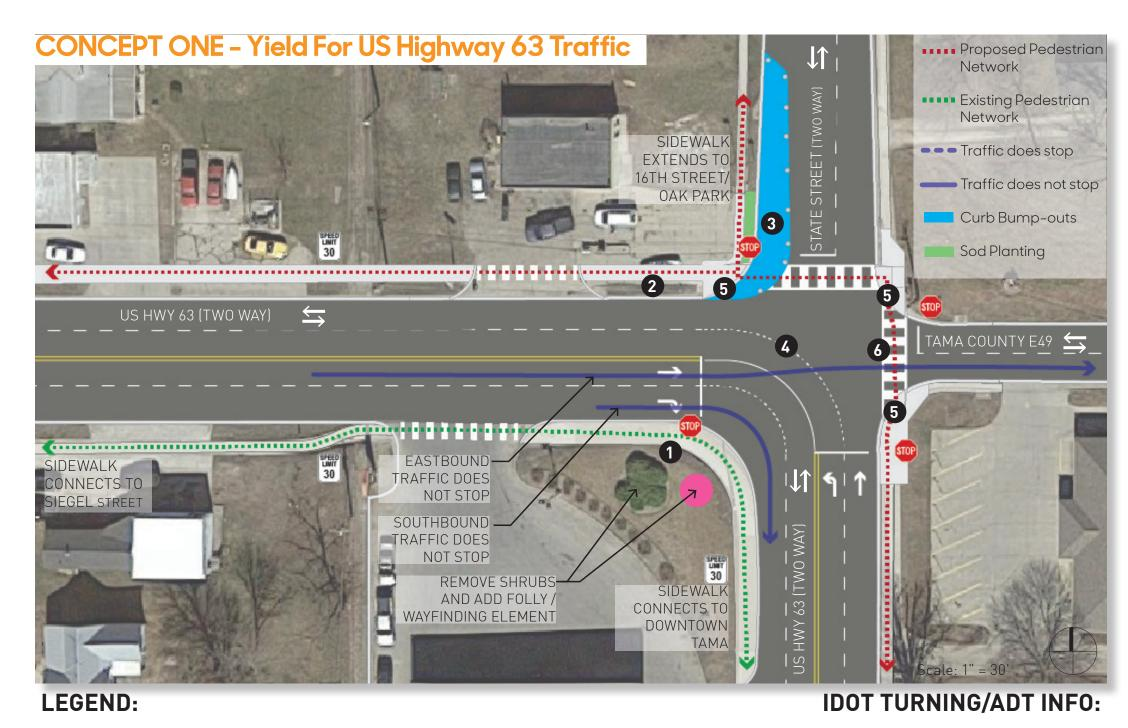
According to the Tama Priorities, residents felt that better pedestrian connections was the third most important Transportation Enhancement Issue. Both concepts provide safe crossing across both streets by providing crosswalks, slowing traffic, and shortening the distance for pedestrians to cross. The proposed sidewalks along US Highway 63 and State Street will help to provide a more complete pedestrian network, satisfying the priorities identified by Tama community members including Better Pedestrian Connections and Better Neighborhood Streetscapes.

"More Accessibility for Seniors"



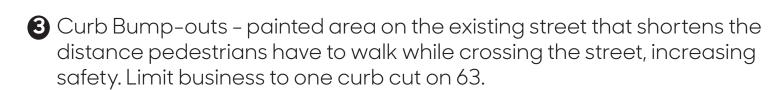
Kids

The Tama Priorities also identified lack of access for seniors and the mobility challenged as a Transportation Enhancement Issue, and both concepts for State Street and US Highway 63 address this issue by providing ADA curb ramps with detectable warning strips at the end of all proposed crosswalks. Yield and stop signs are also proposed to slow incoming traffic and make drivers more aware of potential pedestrian presence, creating a safer crossing environment.



1 Flashing Yield Sign - Slightly slows down US Highway 63 traffic, making drivers aware of potential pedestrians while not requiring a stop to continue onto Highway 63.

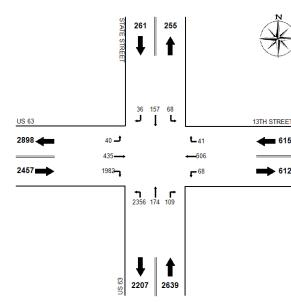


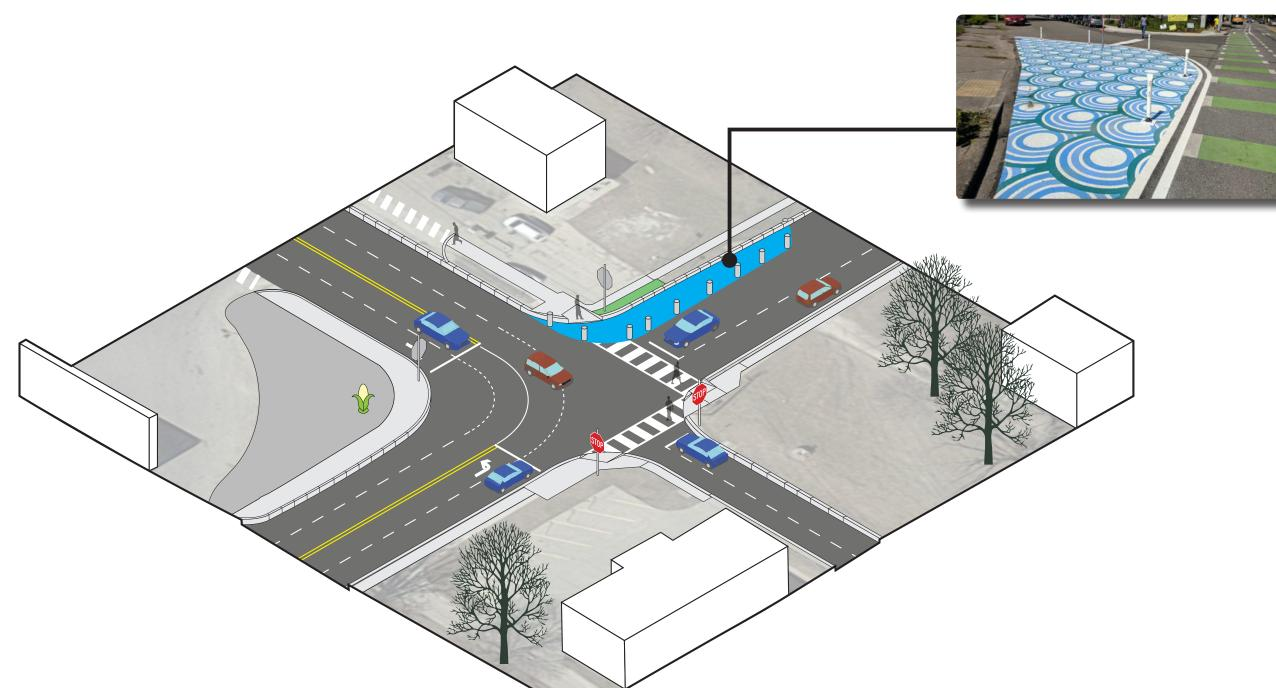


4 Lane Markings - Painted lane markings to guide turning movements.

5 ADA Curb Ramp - Curb ramp with ADA detectable warnings.

6 Crosswalk - Ladder style, white crosswalk no less than 5' wide.



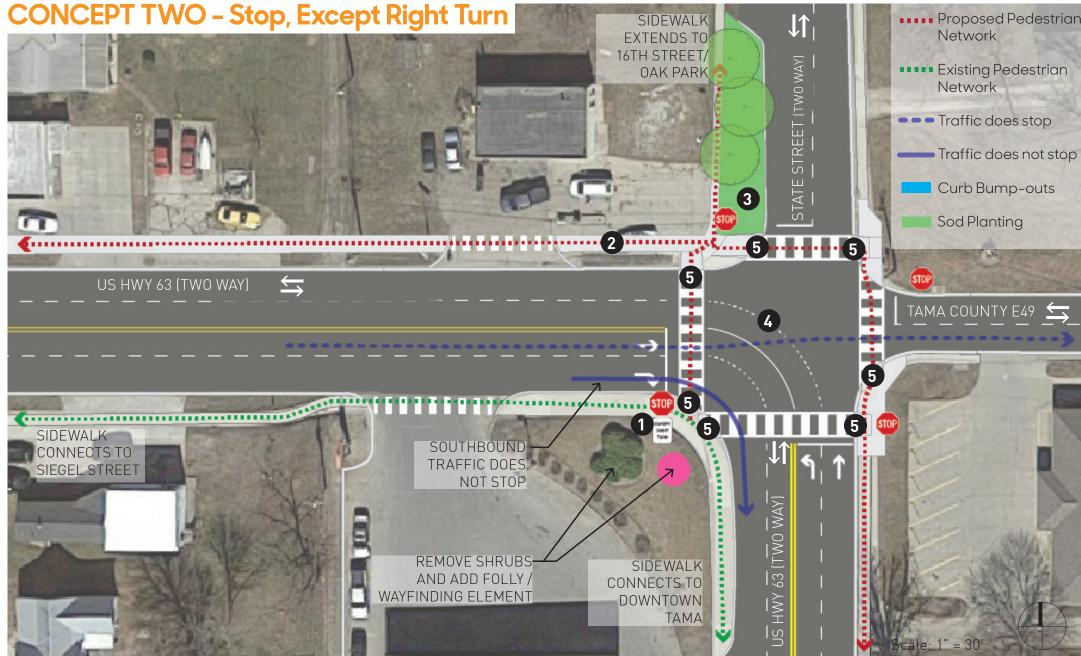


LEGEND:

site design group

LA: Cassandra Rice, PLA, ASLA, Hana Ishikawa, AIA Landscape Designer: Richard Meagher Intern: Paul Hsu

Iowa State University | Trees Forever | Iowa Department of Transportation



1 Stop, Except Right Turn Sign – Eastbound traffic stops while southbound right turns do not stop.

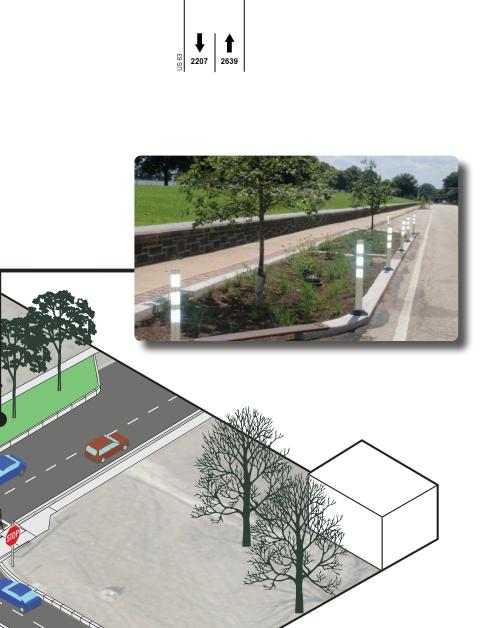




4 Lane Markings - Painted lane markings to guide turning movements.

5 ADA Curb Ramp - Space perpendicular ramp on both sides with detectable warnings.

6 Crosswalk



IDOT TURNING/ADT INFO:





