
Asset: Bicknell Park



Asset: Cottonwood Trail




Asset: Taft Park






Barrier: Intersection at Highways 3 and 169



Barrier: Bridge over 6th Avenue



Barriers: Highway 169 Bridge

What Factors Affect Transportation in Humboldt?

Transportation is integral to small-town life and a vibrant economy. In the context of the Community Visioning Program, we recognize walking, biking, and driving as quintessential modes of travel to various destinations important to residents and visitors. Access to these destinations is crucial for many everyday activities—getting to work and school, participating in community events, and providing for basic needs such as food, health care, and healthy activity.

In this participatory assessment, we want to find out which factors and conditions affect transportation use in Humboldt where these factors and conditions are most prevalent, and how they influence route and transportation choices locally. Because residents have the best knowledge of how Humboldt's transportation system works, we use focused, small-group conversations, mapping, and photos of the best and worst places taken by residents to understand local transportation.

Different Users = Different Needs

transportation features.

To capture insights about transportation from a variety of perspectives, we invited Humboldt residents with different transportation needs to participate in focus groups. A total of 24 residents attended Humboldt's workshop. Participants were separated into four user groups and the Humboldt steering committee.



(2 participants): This user group represents those in the community who engage in outdoor recreation, including cycling, walking, running, swimming, skiing, etc. The availability of multiple venues for outdoor recreation matters to this group.

(4 participants): This user group is directly affected by accessibility barriers such as high

curbing and uneven sidewalks that make it difficult to operate mobility-aiding equipment

effectively. Handicapped parking, curb ramps, and smooth surfaces are critical



Mobility **Impaired**

Older Adults

major concern for this user group. Because some people in this user group do not or are unable to drive, having goods and services within walking distance is important.

(7 participants): Accessibility—both in terms of physical access and proximity—is a





Parents



Steering Committee

(4 participants): This group uses primarily non-motorized modes of transportation, so pedestrian- and bike-friendly streets and sidewalks are important. These users value the ability to get to destinations on foot or via bicycle and having goods and services within walking distance.

(3 participants): Safety of their children is a primary concern of this user group. Access to safe and easy routes to school activities is another significant factor to this group. Parents of young children desire smooth, wide surfaces for strollers.

(4 participants): The common denominator for this user group is that their observations are influenced by special knowledge of the transportation system acquired during the Community Visioning assessment process. As a result, this group is more representative of decision makers.

Transportation Assets and Barriers

Julia Badenhope, Sandra Oberbroeckling, Matthew Gordy, Miao Fangzhou



